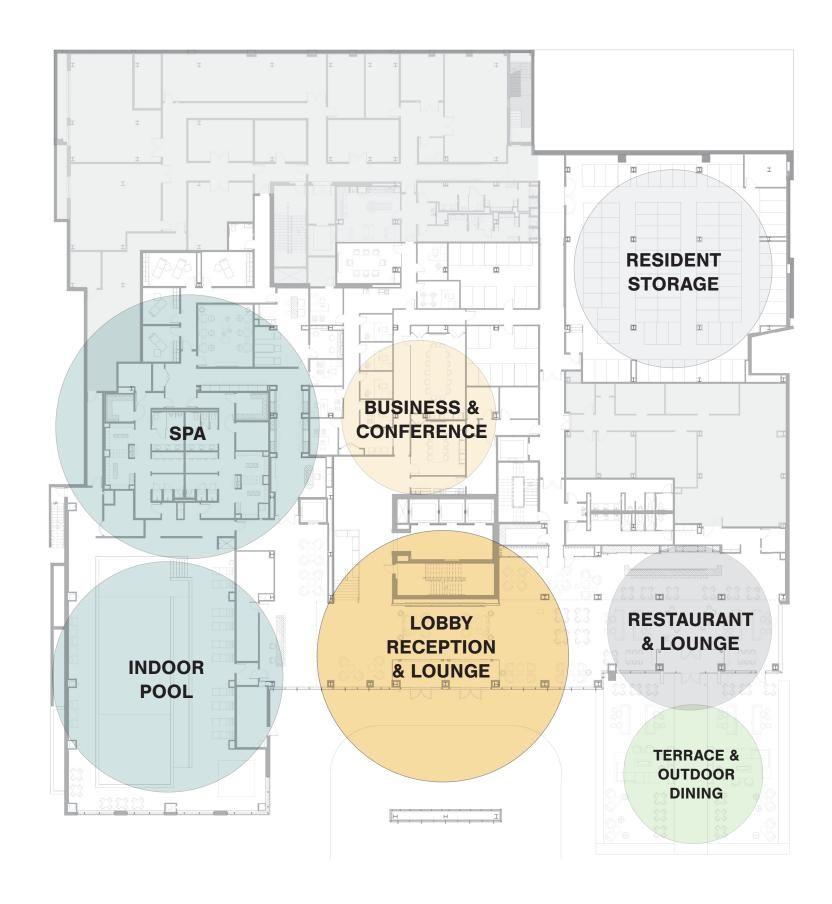
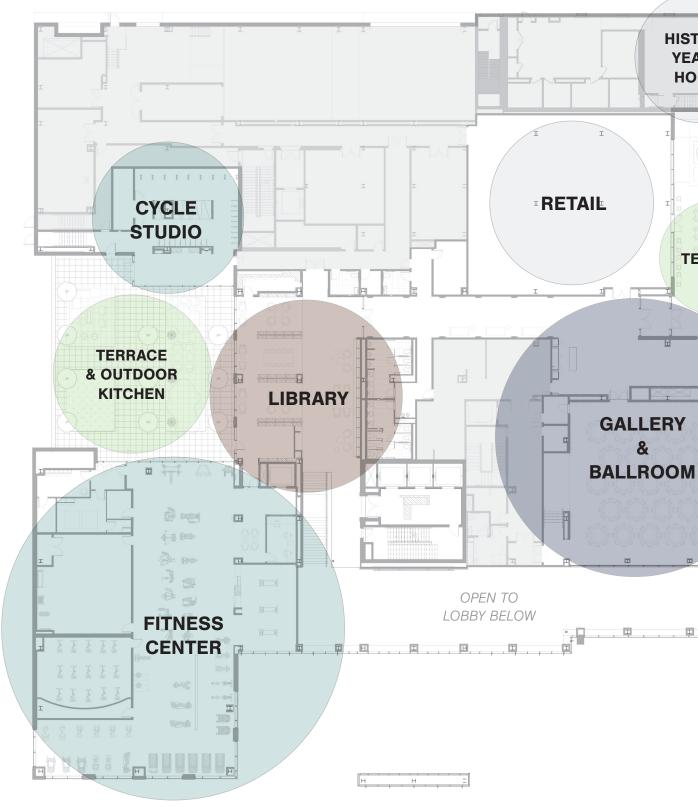
Mosaic BY WILLOW VALLEY COMMUNITIES



<u>NOTE:</u> FLOOR PLANS ILLUSTRATE A GENERAL PLAN WHICH IS SUBJECT TO FUTURE CHANGE AND REVISIONS. DIMENSIONS, BOUNDARIES, FLOORING PATTERNS AND FURNITURE LOCATION ARE FOR ILLUSTRATIVE PURPOSES ONLY AND ARE NOT INTENDED TO BE EXACT.

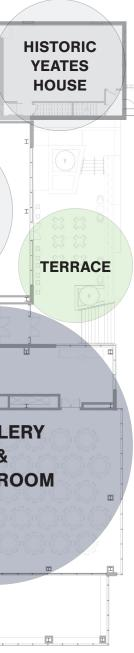
GROUND FLOOR AMENITY PLAN

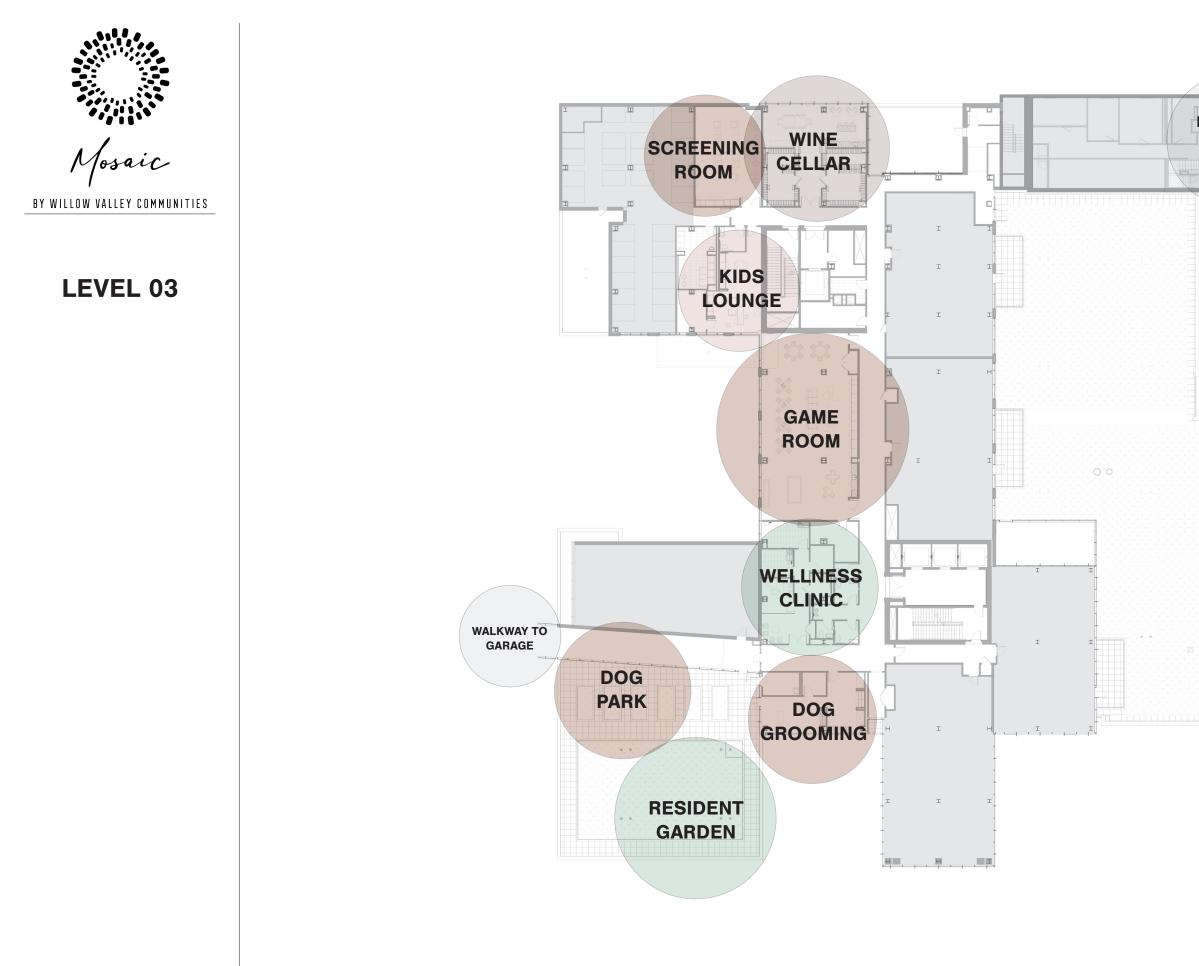




<u>NOTE:</u> FLOOR PLANS ILLUSTRATE A GENERAL PLAN WHICH IS SUBJECT TO FUTURE CHANGE AND REVISIONS. DIMENSIONS, BOUNDARIES, FLOORING PATTERNS AND FURNITURE LOCATION ARE FOR ILLUSTRATIVE PURPOSES ONLY AND ARE NOT INTENDED TO BE EXACT.

LEVEL 02 AMENITY PLAN





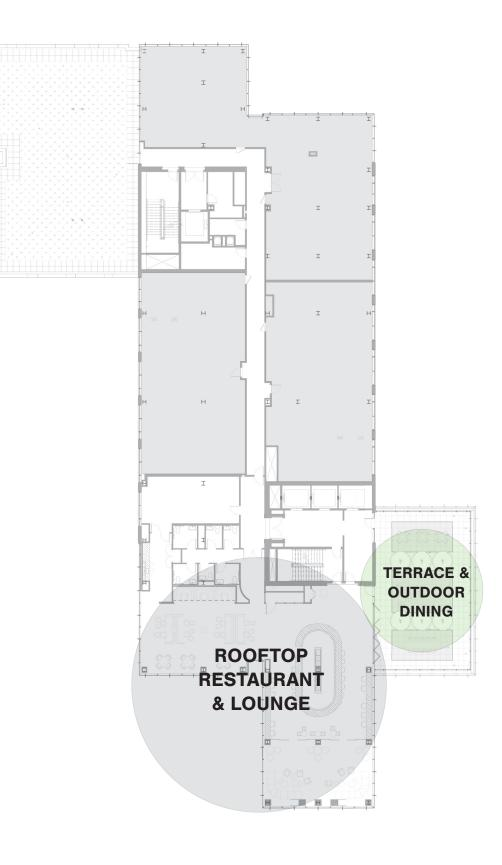
<u>NOTE:</u> FLOOR PLANS ILLUSTRATE A GENERAL PLAN WHICH IS SUBJECT TO FUTURE CHANGE AND REVISIONS. DIMENSIONS, BOUNDARIES, FLOORING PATTERNS AND FURNITURE LOCATION ARE FOR ILLUSTRATIVE PURPOSES ONLY AND ARE NOT INTENDED TO BE EXACT.

LEVEL 03 AMENITY PLAN



o 										
° ⊘ °										
	(
	r	N.	6							
	6	Ζ,								

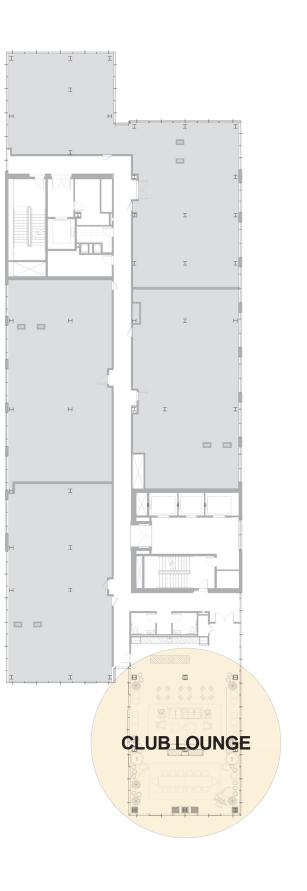




NOTE: FLOOR PLANS ILLUSTRATE A GENERAL PLAN WHICH IS SUBJECT TO FUTURE CHANGE AND REVISIONS. DIMENSIONS, BOUNDARIES, FLOORING PATTERNS AND FURNITURE LOCATION ARE FOR ILLUSTRATIVE PURPOSES ONLY AND ARE NOT INTENDED TO BE EXACT.

LEVEL 16 AMENITY PLAN





NOTE: FLOOR PLANS ILLUSTRATE A GENERAL PLAN WHICH IS SUBJECT TO FUTURE CHANGE AND REVISIONS. DIMENSIONS, BOUNDARIES, FLOORING PATTERNS AND FURNITURE LOCATION ARE FOR ILLUSTRATIVE PURPOSES ONLY AND ARE NOT INTENDED TO BE EXACT.

LEVEL 17 AMENITY PLAN